## Kachchh Tour

## With B. Tech-Civil Geoscience Students IITRAM, Ahmedabad

14 – 18 July 2015

R. V. Karanth

## Geological Tour To Kachchh

Kachchh District in Gujarat State covers a vast area stretching for 300km E-W and 180km N-S with a sparse population. Being a semiarid region surrounded by salty dry and wet land water management gains a significant importance. As seismically Kachchh district is a very active zone in the Indian subcontinent geological studies have greater implication. Geologically it comprises of Mesozoic and Cenozoic sedimentary sequence with some Deccan Traps and associated intrusives. Older basement rocks are not exposed at any part of the district. On account of the tectonic activities the province is dissected by several regional faults by thrusting the land into hill ranges over-riding low-lying plains.

### Regional Faults and Earthquakes in Kachchh

Stresses generated on account of the movement of tectonic plates, such as northerly movement of 'Indian Plate' are accumulated in various parts of the Indian subcontinent such as Kachchh District. When the stresses exceed the elastic limit of rock-mass, the crust ruptures creating large scale 'faults' which in turn result in violent earthquakes. In the region of Kachchh the 'Katrol Hill ranges' as well as 'Kachchh Mainland Hill ranges' have progressively risen up from the 'Bhuj Plains' and 'Banni Plains' along 'Katrol Hill Fault' and 'Kachchh Mainland Fault' respectively resulting in innumerable devastating earthquakes in the past.

Two such devastating earthquakes in the living memory are 'Anjar Earthquake' (M6.1), 21 July 1956 killing around 115 people and the 'Bhuj Earthquake' (M7.7), 26 January 2001 leaving 12,300 Dead in Kachchh District alone.

Earthquake of even greater magnitude had struck Kachchh two centuries ago; 1819 Rann of Kachchh Earthquake' (M7.7 to 8.2) which threw the northern part of Kachchh by 6m high ridge for a stretch of over 1000km along a fault termed as 'Allah Bund' and created the vast 'Sindri Lake' and caused 1,543 deaths.

- RVK

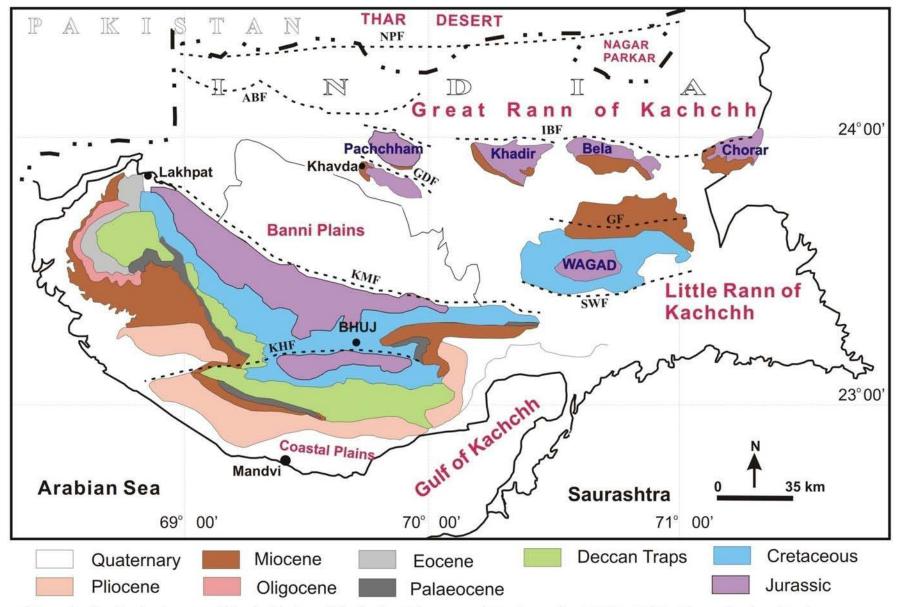


Plate 2: Geological map of Kachchh (modified after Biswas and Deshpande, 1970). NPF- Nagar Parkar Fault; ABF- Allah Bund Fault; IBF- Island Belt Fault; KMF- Kachchh Mainland Fault; KHF- Katrol Hill Fault; SWF- South Wagad Fault; GF- Gedi Fault; GDF- Goradongar Fault Karanth and Gadhavi, 2007

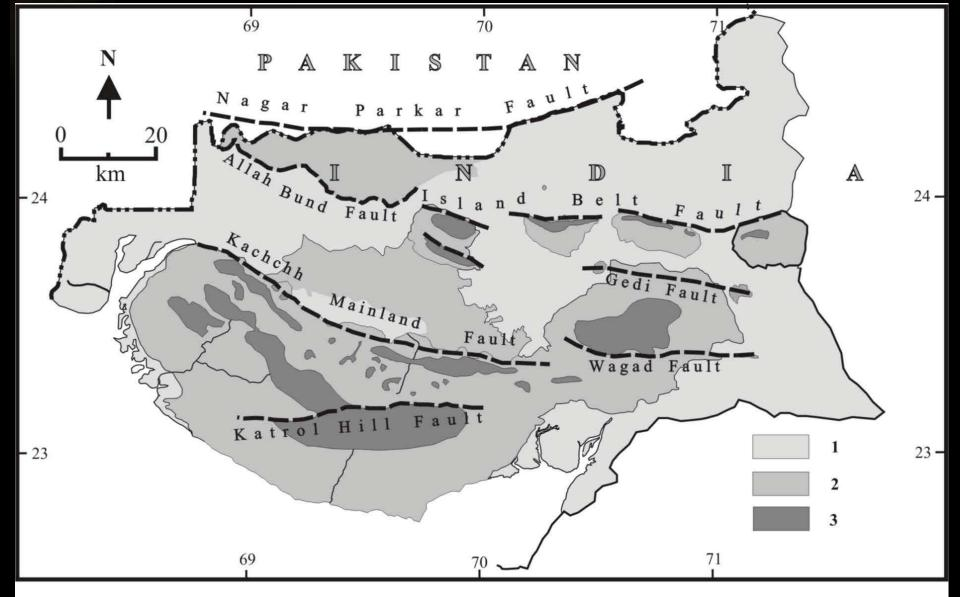



Fig. 1.2: Physiographic map of Kachchh

- (1) Area inundated by water during rainy season; (2) Area remaining dry throughout the year;

(3) Hill ranges and highlands




Katrol Hill has risen up abutting the Bhuj Plains on account of the northerly movement of Indian Plate. Anjar, the town that was devastated by the earthquake of 1956, is located at the eastern part of the Katrol Hill range.






Narrow and deep gorges carved by streams in Kachchh indicate the role of Neotectonic activities. As the region is rapidly rising on account of compressive forces the streams are swiftly incising the rock mass without having much time to spread laterally.



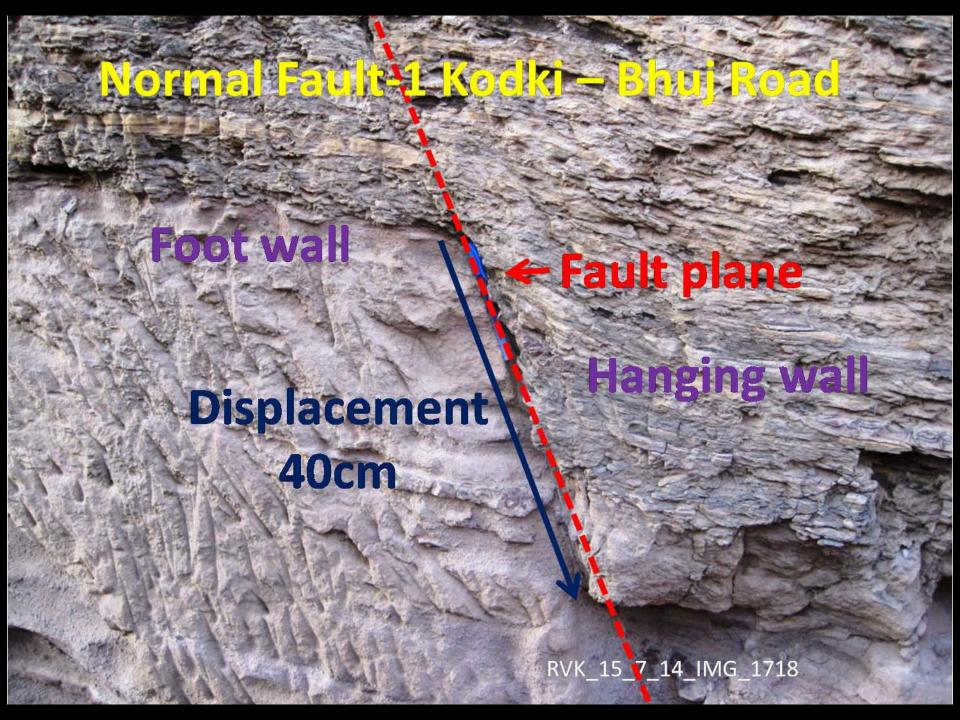















# Normal Fault-3, Kodki – Bhuj Road RVK\_15\_7\_14\_IMG\_1721













Destruction in Kachchh 26 January 2001 Earthquake



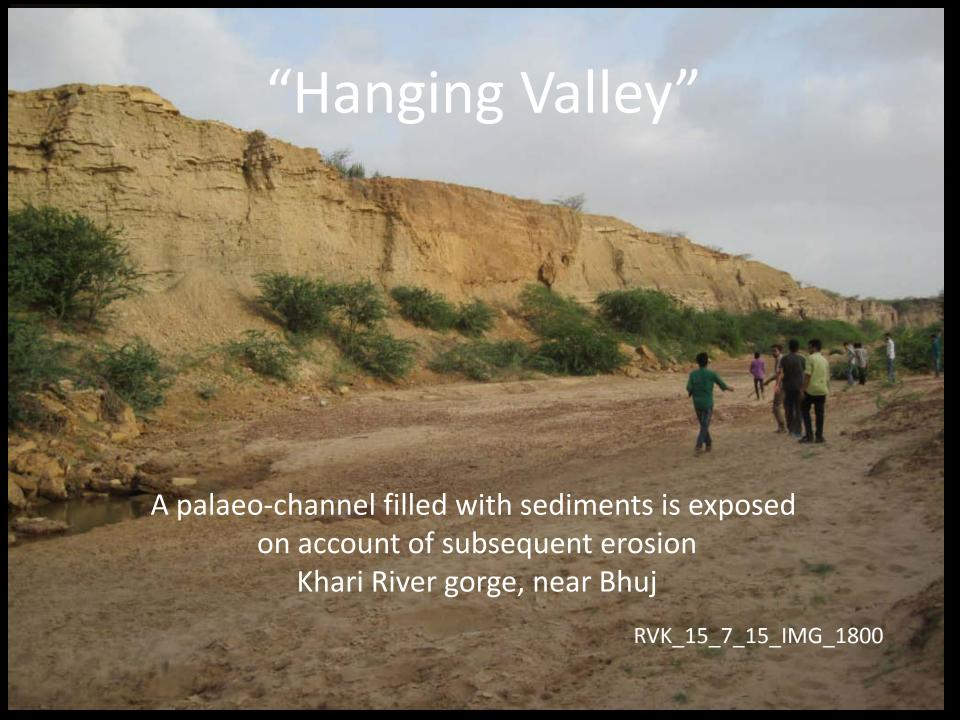
### Jawaharnagar During 26 January 2001 Earthquake






# Sun Temple, Kotai along Kachchh Mainland Fault RVK\_15\_7\_15\_IMG\_1748










## The Ghost Town of Lakhpat







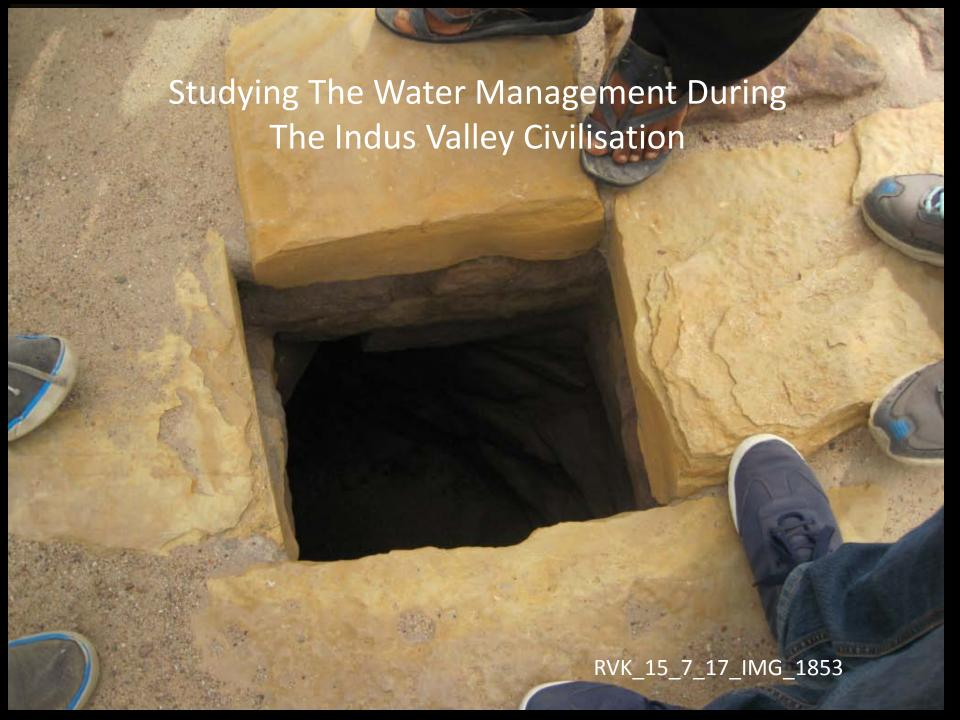


## The Great Rann of Kachchh The 'White Rann'

On the way to Dholavira









Being Located in Arid Region with Scanty Rainfall, Surrounded by 'Neither a Land nor a Sea'-type Dry and Wet Salty Environment, Water Management Formed a Very Important Part of Their Life

RVK\_15\_7\_17\_IMG\_1860



